


Land improvement Project

Land Residential

WELLSVILLE, UTAH



LOCATION

AREA

Wellsville; Young Ward;


Hyrum


COUNTY

Cache

DIRECTION FACES

South





SCHOOL INFORMATION

ELEM SCHOOL DISTRICT:

CACHE

MIDD SCHOOL DISTRICT:

CACHE

HIGH SCHOOL DISTRICT:

CACHE

ELEMENTARY SCHOOL:

WELLSVILLE

MIDDLE SCHOOL:

SOUTH CACHE

HIGH SCHOOL:

MOUNTAIN CREST

Utility Description:

Gas

STUBBED



Power

STUBBED

Sewer

STUBBED

LOT FEATURES

• PROPERTY VIEW: VALLEY

• LOT SIZE (ACRES): 2.9

• LOT SIZE (SQ. FT.): 126,324

· LOT SIZE: 2.9

• LOT DIMENSIONS: 259.0 X 644.0 X 0.0


• FRONTAGE FEET: 259

• TOPOGRAPHY: TERRAIN: MOUNTAIN

• LOT FEATURES: TERRAIN: MOUNTAIN, VIEW: MOUNTAIN,

VIEW: VALLEY





Land Project

